

Rising with temperature! **Reconstructing the** hydroclimatic record of Lake Naivasha with Earth **Observation**

David Ongo – RCMRD

dr.ir. Salama Suhyb – University of Twente

dr. ir. Rogier Van der Velde - University of Twente

ESA UNCLASSIFIED – For ESA Official Use Only

→ THE EUROPEAN SPACE AGENCY

Scientific background



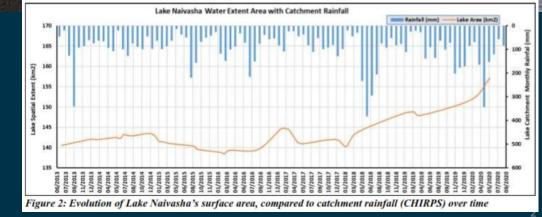
The water level of Naivasha Lake has been rising at unprecedented rates, damaging the Lake's ecosystem services and social-economic goods.

The leading hypothesis is climate change (e.g. increase in precipitation) but also changes in land use/land cover (e.g. increase in siltation and change in hydrology) may have an effect.

This project will study the climate change hypotheses by use Earth Observation (EO) data and models to map the distribution of precipitation, evaporation, water extent and level, and the sedimentation rate.

ITC and RCMRD will develop a framework integrating these EO-products to reconstruct the Lake's hydroclimatic record and attribute the Lake's water level fluctuations to the different hydro-meteorological drivers.

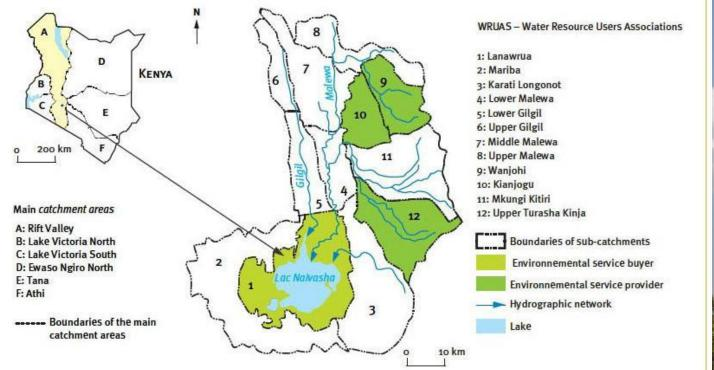




Study Area



- Naivasha is RAMSAR site classified as wetland of international importance High number of Hippos, Flamingos, Variety of Birds
- An important source of fresh water in the area
- Horticultural farms Source of vegetable, flowers
- High population, pollution, High water abstraction Rapid increase in the spatial extent





Breakdown structure



To achieve the project's aim the research, is broken down into four main work packages (WPs):

- WP1: Mapping Precipitation Evaporation distributed over the Lake
 - CHIRPS rainfall will be combined with LSA-SAF derived evaporation
- WP2: Mapping lake water extent
 - ESA CCI Lake water extent product will be validated using Sentinel-1 and -2 extents
- WP3: Mapping siltation processes
 - Siltation processes will be reconstruction using Sentinel-2 MSI and modelling
- WP4: Reconstruction of the lake's water budget
 - Annual freshwater budget is determined using the outcomes of WPs 1, 2, and 3

Precipitation-Evaporation

Lake extent


reconstruction of the Lake's water budget



Attribute fluctuations in the Lake level rise to the main hydro-meteorological

drivers


Siltation rate



Data Sources



Satellite Data and Products



ESA Missions:

Sentinel-1, data product: IW Level-1 GRD, Sentinel-2 data product: 1C, temporal range: Products under ESA's Climate Change Initiative Lakes project,

Non-ESA EO Data

Non-ESA ESA data to be used in the project are: Precipitation estimates from the Climate Hazard Group InfraRed Precipitation with Station (CHIRPS) Radiative fluxes and surface properties (temperature and albedo) from the EUMETSAT Land Surface Analysis-Satellite Applications Facility (LSA-SAF)

Model Output



Soil and Water Analysis Tool – SWAT (EO based data inputs – Long term trajectory)

In-Situ Measurements



In-situ and Ancillary Data:

Field excursion will be carried out to measure

- Bathymetry using Fishfinder sonar (DP0H10S10),
- 2- Water level using in-situ Solinst calibrated digital level logger,

3- Turbidity using the Digital Tubidiet Sensor DTS12,

4- Collect data from the six hydrometeorological stations (five Bowen ratio and one EddyCovariance system) owned by ITC around the Lake.

used to check the current state of the Lake and

validate EO products

→ THE EUROPEAN SPACE AGENCY

Research activities

t



Activity	Month											36*20°E 36*25°E	
	1	2	3	4	5	6	7	8	9	10	11	12	
A1. Mapping Precipitation–Evaporation distribution over the Lake;													
A2. Mapping lake water extent;													
A3. Mapping suspended sediments ;													
A4. Reconstruction of the Lake's water budget.													
A5. Final report													36°20°E 36°25°E
A6. Fieldwork of Ongo													
A7. ITC staff visits to Kenya													
A8. Ongo's visit to ITC													
A9. Attending conferences													

Measuring light intensity

→

_

+ + 💥

Project Team






David Ongo RCMRD davidongo254@gmail.com dongo@rcmrd.org



dr. ir. Salama Suhyb University of Twente - ITC s.salama@utwente.nl



dr. ir. Rogier Van der Velde University of Twente - ITC **r.**vandervelde@utwente.nl



Dr. Vincent Odongo ILRI v.odongo@cgiar.org

*



Dr. Majamabo Gamoyo RCMRD mgamoyo@rcmrd.org